

# NEW AL WUROOD INTERNATIONAL SCHOOL, JEDDAH, K.S.A

### Affiliated to CBSE – New Delhi, Affiliation No. 5730008

**EVALUATION 2: 2021-22** 

**GRADE: 5** 

## SUBJECT: SOCIAL SCIENCE(BLOCK 13 &14) WORKSHEET -1

Fill in the blanks.
1. Map which follows a particular theme is called as
2 divides the Earth into Northern and Southern hemispheres.
3. Equator is at degree latitude.
4. 66 ½ N latitude is known as
5. The feature of a map which uses colours and symbols is
6. The title is an of the map.
7. All parallel circles from equator up to the poles are the
8. The map shows landforms and water bodies.
9 is a picture of a place.
10 tells us the directions in a map.
Write whether True or False
1. Indian Standard Time is 5 hours and 30 minutes ahead of GMT.
2. Maps are all same size.
3. The distance between the longitudes decreases steadily pole ward and become zero at the poles.

4. A map tells us more about a particular place.

- 5. There are 5 features of a map.
- 6. We can locate a place by looking at its latitude and longitude.
- 7. Local time remains as same as the Standard time.
- 8. The Eskimos who live in the North Pole, used driftwood, bones and pebbles to represent routes or trading grounds.
- 9. Map is the true representation of the Earth.
- 10. Different types of maps tells us about different things about a place.

#### Name the following.

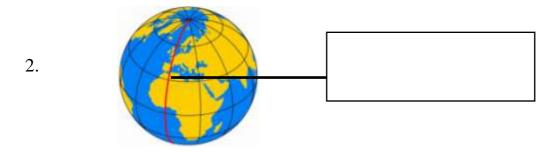
- 1. Internationally accepted demarcation running between North Pole and South Pole.
- 2. A three-dimensional model of Earth.
- 3. The longitude which is adapted as the Indian Standard Meridian.
- 4. It divides Earth into Eastern and Western hemisphere.
- 5. In which hemisphere is the Tropic of Cancer located in?
- 6. Indian Standard Time is 5 hours and 30 minutes ahead of GMT.
- 7. Imaginary lines running from North to South Pole.
- 8. The Zone which receives maximum heat.
- 9. Number of longitudes of Earth.
- 10. Imaginary lines of Earth which never meet

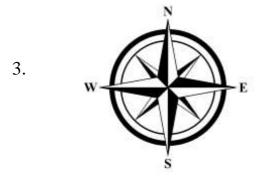
# Identify the picture and write 2 lines each.

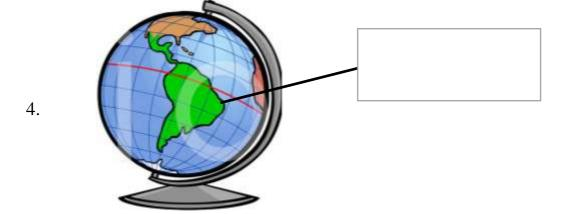
1.



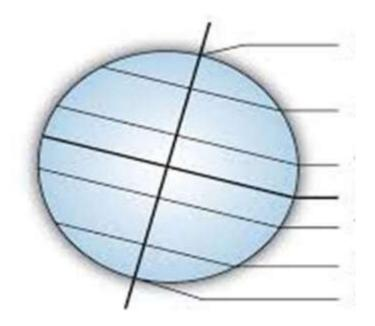
Page 2 of 4







# I. Label the important latitudes in the given picture.



# II. Answer the following questions.

- 1. Name different types of maps. Write 1-2 sentences about each.
- 2. How does a legend or key help to read a map?
- 3. List 2-3 ways in which you will use a map or a globe.
- 4. List important longitudes and their significance.
- 5. In which hemisphere is India located? How do you know?

\*\*\*\*\*\*\*\*\*\*\*\*